SOUTH AUSTRALIA

sea eagles

TRAVEL. OUR WAY. DISCOVER YOUR WILD SIDE!

Your adventure begins in Adelaide, one of Australia's most elegant and laid-back Wildlife? Of course! The region is teeming with all the Aussie classics – cities. It's also a city with a serious soft spot for great food and wine, and barely kangaroos, koalas, emus and wombats – while twitchers are spoiled for rare an hour outside of the city you'll discover why: the Barossa and Clare Valley are right on the doorstep.

Follow the sun west and you'll discover Yorke Peninsula – a holiday destination for generations of families who indulge in its beaches – and then you're on the road to the fabled Eyre Peninsula.

Eyre is a region of untamed beauty that extends from Whyalla to Port Lincoln and Ceduna. From Ceduna you enter the Far West and the official start of the Nullarbor. The Eyre and Far West region is a beguiling mix of rugged beaches coastal cliffs, ancient geological formations, epic wildlife and more than 100 National Parks – including the Nullarbor Wilderness Protection Area.

Don't miss Evre's many hidden treasures. Stretch the legs with a hike at Carappee Hill, The Roora Trail and Hiltaba Nature Reserve. Discover ancient monoliths including Murphy's Haystacks and Pildappa Rock with its wave formation. And for lovers of the Outback, the Gawler Ranges, with its vast landscapes, is a place to reconnect with nature - and yourself.

Eyre Peninsula is famous for its seafood, producing some of Australia's finest. Take a detour along the Seafood Frontier Touring Route from Whyalla to Port Lincoln and Ceduna for the ultimate seafood safari – a mix of astonishing scenery and premium produce, including King George whiting, oysters, tuna,

SOUTH AUSTRALIA

TOWN BY TOWN

ADELAIDE TO PORT AUGUSTA

prawns, calamari, kingfish, lobster, abalone and mussels.

Adelaide combines exceptional food and wine, heritage architecture, lush parklands and pristine beaches. Head out of Adelaide and you'll reach the Barossa and the Clare Valley. From here you can venture to Wallaroo on the Yorke Peninsula and take the ferry to Lucky Bay or continue to Port Augusta. In Port Augusta, the Wadlata Interpretive Centre offers insights into the region's geology, Aboriginal dreaming, Outback explorers and more.

DETOUR: WHYALLA

Take a stroll on Whyalla's unique circular jetty. During winter, Whyalla is home to the world's only aggregation of giant Australian cuttlefish. Contact the Whyalla Visitor Information Centre for tour information.

DETOUR: SEAFOOD FRONTIER TOURING ROUTE

Continue to Port Lincoln, the seafood capital of Australia. Swim with sea lions and cage-dive with great white sharks. Shuck oysters at Coffin Bay and dine on the world's premium seafood. Follow the purple lollypop signs for the ultimate seafood safari. Continue to Ceduna and rejoin the Eyre Highway.

NUTTBUSH RETREAT - PANDURRA STATION Located 40 kilometres west of Port Augusta, Pandurra Station has been owned

by the Nutt family since 1895. They offer various styles of accommodation.

THE GAWLER RANGES

The Gawler Ranges encompasses 12,000ha of remote, pristine Australian wilderness, encompassing rocky gorges, red sand, white salt lakes and incredible wildlife (it's one of few places in Australia where three species of large kangaroos can be seen, and is home to over 100 bird species). Access points from Iron Knob, Kimba, Wudinna and Minnipa.

IRON KNOB

Iron Knob is synonymous with the early development of BHP and the birth of the Australian steel industry. Iron ore was discovered at Iron Knob in 1894.

 Mining Museum and mine lookout tours Gateway to the Gawler Ranges including Mt lve Station and Lake Gairdner

KIMBA

Admire the amazing artwork on the local silos, browse the historical museum and camp at the award-winning Kimba recreational reserve.

 Kimba and the Gawler Ranges Historical Museum • Silo Art The Big Galah and Halfway Across Australia Sign • Workshop 26

WUDINNA

Wudinna has a relaxed Outback feel and good general services. The huge granite formations of Mount Wudinna and Turtle Rock are nearby.

 Australian Farmer Granite Sculpture • Gawler Ranges Wilderness Safari tour Apex Park, Splash Pad and Jumping Pillow • Wudinna Rocks Scenic Trail

MINNIPA

At Minnipa you'll find plenty more rocky outcrops to explore. With its spectacular wave formation, Pildappa is great for a hike and sunsets. Continue along the Gawler Ranges scenic route, or onto Hiltaba Nature Reserve – a little known

Outback paradise with abundant wildlife

Pildappa and Tcharkulda Rocks Scenic Route Guided tours of the Minnipa Agricultural Centre • Gawler Ranges Scenic Route Camp and hike in Hiltaba Nature Reserve (also accessed from Wirrulla)

DETOUR: WEST COAST BAYS

A detour will allow you to explore beautiful bays of the Eyre Peninsula's West Coast. Swim with sea lions at Baird Bay, enjoy the coastal vistas and drives around Venus Bay and Streaky Bay, and taste oysters at Smoky Bay. • Murphy's Haystacks • Talia Caves and rock pools • Swim with sea lions and dolphins at Baird Bay and visit Point Labatt • The Westall Way and Cape Bauer driving loops • Book an oyster farm tour with SA Premium Oysters at Smoky Bay

CEDUNA

The name Ceduna is a derivative of the Aboriginal word 'Chedoona' meaning 'resting place'. Visit Ceduna Arts to purchase a masterpiece from some of Australia's most talented Aboriginal artists and learn about the spiritual connection Aboriginal peoples have with the land. View deserttosea.com.au for Aboriginal tours and experiences. Visit the Ceduna Visitor Information Centre to pick up your Nullarbor links score card (and rent some clubs). This is your last major commercial hub so stock up on supplies

 Ceduna Arts • Pinky Point Lookout • Ceduna National Trust Museum Goog's Track (4WD only)

PENONG

Penong is home to dozens of working windmills, including 'Bruce', Australia's biggest! Take a detour to visit the surf mecca of Cactus Beach and Lake MacDonnell (which turns pink when algae conditions are right). West of Penong, pull in at Scotesco to see the big wombat.

birdlife and large raptors including wedge tailed eagles and white bellied

Marine wildlife viewing is among the world's best. Swim with dolphins, leafy sea dragons, sea lions and giant Australian cuttlefish (during winter). The Neptune

Islands (off Port Lincoln) are famous for cage diving encounters with great white

sharks; and during winter, whales are known to travel to the Nullarbor; they can

be seen from Fowlers Bay, Head of Bight and off the Bunda Cliffs.

• Windmills of Penong • Lake MacDonnell, Point Sinclair and Cactus Beach Scotesco big wombat

FOWLERS BAY

A former whaling station until 1843, Fowlers Bay is historic, picturesque and surrounded by sandhills. The stunning bay is a fantastic fishing spot and offers some of the best whale watching in Australia.

• Whale watching boat tours - (July to October) • Sandboarding (BYO board) • Jetty fishing and surf fishing (Mexican Hat and Scott's Beach – 4WD access)

DETOUR: MARALINGA

In the 1950s the Aboriginal peoples who occupied the Western Desert Areas were forcibly removed when Maralinga became an atomic bomb testing site. Tours of Maralinga operate between April and October; advance booking required. Visit maralingatours.com.au

• Two Day/One Night – Self Drive and Camp Tour. From the Eyre Highway turn onto the Jacinth Ambrosia Mine Access Road. (Arrive the day before the tour) • Full Day Maralinga Mysteries flying tour with Chinta Air Safaris

YALATA

After Fowlers Bay you'll pass Yalata Indigenous Protection Area spanning over 458.000 hectares. The Yalata Community is closed to the public, a permit is required if venturing off the highway. The region has several (very popular) 4WD coastal camps with fantastic fishing. Campsites must be booked in advance. Visit valata.com.au

• Camp and fish along the Yalata coast (advance permit required) Camp or Stay at the Yalata Caravan Park (cabins and campsites available)

• Buy Aboriginal art at the Yalata Roadhouse · 'Look out for camels, wombats and kangaroos' sign, just past Yalata Roadhouse

HEAD OF BIGHT

Head of Bight is a unique mini desert of towering sand dunes and coastal cliffs. The clifftop boardwalk and viewing platforms offer remarkable views year-round of the Bunda Cliffs, and from June the waters below become a southern right whale nursery, providing some of the best land-based whale watching in the world. The Interpretive Centre is a wealth of information, well worth a stop year-round.

A reduced entry fee is offered in non-whale season. (Yalata permit is not required). NULLARBOR ROADHOUSE

From Head of Bight, you'll enter the Nullarbor Wilderness Protection Area and the start of the Treeless Plain. Stay and play at the Nullarbor Roadhouse, explore the Murrawijinie Caves and take a scenic flight over Head of Bight and Bunda Cliffs. Scenic flight with Chinta Air Safaris
 Murrawijinie Caves
 Old Nullarbor Station

THE NULLARBOR WILDERNESS **PROTECTION AREA (WPA)**

The WPA covers almost a million hectares and affords the highest level of environmental protection in SA. These are the ancestral lands of the Mirning, Far West Coast Aboriginal Peoples who help manage the significant cultural, environmental and geological values of this area. They are a very welcoming people and ask that you respect the WPA by keeping to tracks, observing signage and leaving everything as you found it. Travellers are able to detour from the highway to view the Murrawijinie Caves, Koonalda Homestead and Koonalda Cave. Caves on the Nullarbor hold great cultural significance and entering caves is not permitted without a permit (except the Murrawijinie Caves). Camping within the WPA is by permit only: Koonalda Homestead camping can be booked online at parks.sa.gov.au. Camping is also available within signposted roadside stops and rest areas adjacent to Eyre Highway One.

WA/SA BORDER VILLAGE

DISCOVER YOUR

HILD SIDE

 Border Village International Signpost and 'Rooey II' statue Look for the dotted SA/WA border lines • Wilson's Bluff Lookout • Plaque commemorating Eyre's and Wylie's Nullarbor crossing in 1840–41

nportant information: To protect the agricultural industries from the spread of fruit fly, all fruit, vegetables and plant materials will be confiscated at the SA/ VA border, for those travelling west. agric.wa.gov.au

STHOAUS



Shire of Dundas

The Shire of Dundas extends from the Norseman Woodlands to the Eucla Coast and offers travellers a diverse and rugged landscape to explore. The excitement of the great Nullarbor road trip will be even shady parks and an aquatic centre all await you in Norseman. more enhanced if you know you are prepared, well informed and take your time to enjoy the journey

Whether you are at the start of your Nullarbor journey or at its completion the town of Norseman is a great place to spend a couple of days stocking up for long drive ahead or restocking and enjoying



Ball Contraction of the

92 km

other communication local advice.

ween dusk and dawn.







m m -Ack < m ES NO Οž D

ᄝᆯ

0 O D



a welcome rest. Heritage trails, amazing granite outcrops, historical displays, stunning photographic gallery, essential supplies, cafes, Make sure you stop at the Woodlands Cultural, Community and Visitor Centre (contact details below) where you will find friendly staff ready to assist you with all the travel information you require regarding accommodation, road conditions, fuel stops and community events.

Woodlands Cultural, Community and Visitor Centre

78 Prinsep Street, Norseman P (08) 9039 0040 E tourism@dundas.wa.gov.au W dundas.wa.gov.au

Explore the rich history of the **Goldfields and its** mining heritage.

Discover the unique role the town has played in WA and its place at the edge of the Nullarbor Plain.

FREE ENTRY OPEN DAILY | 10AM - 3PM Please check our website for public holiday hours

• Hannan Street, Kalgoorlie, WA **(**08) 9021 8533



Ψ







WALK THE ICONIC CIRCULAR JETTY SEE FIRE IN THE SKY IN A BLAZING SUNSET EXPLORE THE UNIQUE BEACHES BACK DROPPED BY THE ANCIENT SOUTHERN FLINDERS RANGES UNEARTH 4WD TRACKS, MUSEUMS, **ART. SHOPPING & EVENTS** WITNESS THE CAMOUFLAGE AND COLOURFUL MATING RITUALS OF WHYALLA'S DISTINCTIVE GIANT CUTTLEFISH FEEL THE HEAT OF THE WHYALLA STEELWORKS WALK THE DECKS OF A FORMER WARSHIP NOW HIGH AND DRY 2KMS FROM THE SEA

IGNITE YOUR SPIRIT AND UNEARTH YOUR WILD SIDE



WHYALLA OFFERS NATURAL WONDERS CONTRASTED WITH INDUSTRY IN VIVID LANDSCAPES, AQUATIC SERENITY, AMAZING SEA LIFE AND UNFORGETTABLE ADVENTURES

RESPONSIBLE TRAVEL

Travelling the Nullarbor is remote Australia at its best but the journey shouldn't be undertaken without a bit of planning. These tips will help you travel safely and responsibly

Stay in contact: Mobile coverage is limited to roadhouses. Plan fuel, food and rest stops ahead and download Emergency+ or take

Check road conditions: Outback road conditions can change quickly depending on the weather. Adhere to warnings and seek

Avoid driving at night: Prevent wildlife fatalities (and damage to your car) by avoiding driving

Respect culture: Please be respectful of the boriginal peoples and communities that call the Nullarbor home. Do not enter Aboriginal ommunities or lands without permission

Camp only in designated areas: Where possible book your campsite in advance. Visit eyrepeninsula.com/camping

Keep on track: Protect the fragile ecosystems by keeping to designated tracks.

Beware of unstable cliffs: Undercut cliffs are a safety hazard. Obey signs and keep a safe

Give wildlife space: For your safety and theirs, don't get too close. Maintain the legal distance from whales, dolphins, and seals.

Think beach safety: Beaches along the route are NOT patrolled. Be aware of swells and rips. 4WDs on beaches: Ensure you are equipped and can get yourself out of trouble. Check tides, and don't drive on vegetation or above

the high tide line Vehicle hygiene: Vehicles driven offroad spread weeds that can destroy local ecosystems. Wash your vehicle frequently

Drone usage: All drone operation in and over National Parks, including the Nullarbor Wilderness Protection Area, is illegal.

Check for fire bans: If it is safe to have a fire, bring your own firewood. Be mindful of waste disposal: Plan toilet stops

and use designated dump points. Carry your rubbish, and deposit in bins provided at rest stops and roadhouses. Download the Nullarbor map before

you go: Visit nullarbormap.com.au. Follow ne automatic prompts on an Android phone. Select 'Add to Home screen' on an iPhone. Install on a computer using Chrome – Click the three dots top right and Install 'Nullarbor Map'.

Nullarbor Links World's Longest Golf Course

P 1800 088 589 E VISITOR.CENTRE@WHYALLA.SA.GOV.AU W WHYALLA.COM

Nullarbor Links, 'World's Longest Golf Course', is unique. This 18-hole par 72 golf course spans 1,365 kilometres with one hole in each participating town or roadhouse along the Eyre Highway from Ceduna in South Australia to Kalgoorlie in

Western Australia Each hole includes a synthetic green, tee and somewhat rugged outback-style natural terrain fairway. The course provides visitors with a quintessential Australian golfing experience that is unmatched anywhere else in the world

"Chasing the Sun" Golf Tournament has established itself as a brilliant Australian golfing experience, from the very first sig of champagne on Saturday morning at Ceduna, through to toasting the setting sun in Kalgoorlie 7 days later.

This is a memorable journey, taking you on a drive to Australia's famous ovster beds in Ceduna, then to the wheat and sheep farming districts of Penong, Nundroo and the beautiful waters of Fowlers Bay 'ou venture passed the whales and the beautiful coastline at

Nullarbor to arrive at the beaches of Eucla, to meet the Pirate and claim your treasure. Clutching your gold you move on to the remains of Skylab at Balladonia. The Indigenous art and dance of the Ngadju people in

Norseman will feature strongly in your memories of the festival. The next morning you journey on to nickel mining land sailing at Kambalda and then finally to Australia's go

For more information visit www.nullarborlinks.com

Nullarbor Links is proudly supported by

e candidae 🚛 🦾 🤇 shakespeare Aland Canto (1997) 🖬 🏭 👬 🛶 🕬 (Woodcoold tales but hand OAcclaim Construction DAVRIC --- Control



WESTERN AUSTRALIA

WONDROUS, OTHERWORLDLY AND DREAMLIKE

Whether your destination is the turquoise sea or the Golden Outback, a weekend or week-long trip offers ample rewards. From baffling rock formations and ancient Aboriginal sites to sweeping green vineyards of worldclass wineries and unbelievably clear ocean waters. Western Australia is the land of endless exploration

Venture up to Australia's north west, renowned for its spectacular Outback wilderness – with breathtaking gorges, cascading waterfalls, pristine beaches, remote islands and tropical Broome

The Coral Coast is a marine playground full of wildlife encounters such as inquisitive sea lions, playful dolphins and giant whale sharks. Explore the Shark Bay World-heritage Area or get close to nature at the Ningaloo Marine Park. Australia's Golden Outback is epic road trip country, with everything from

Perth is Western Australia's capital, renowned for its warm, sunny coastal climate and relaxed lifestyle. Nestled on the banks of the Swan River and flanked by the stunning Kings Park botanical gardens, Perth is a city in harmony with nature. To the south of Perth, you'll find rolling hills, majestic forests, the award-winning wine regions of Margaret River, spectacular beaches and breathtaking scenery. Go hiking, surfing, diving and caving or just tantalise your taste buds with fine wines and outstanding cuisine.

Be inspired with these unmissable experiences and create your dream holiday.



PERTH TO NARROGIN

Narrogin is home to one of WA's newest national parks, Dryandra Woodland National Park. The park is home to the largest remnant of native vegetation in the western Wheatbelt – a valuable and diverse conservation area with great walking trails.

KALGOORLIE

Kalgoorlie / Karlkurla-Boulder and the Goldfields offer a real Australian Outback adventure and a fascinating insight into the region's colourful gold rush history. The towns and small communities of the Goldfields were built on the hopes and dreams of fortune-seekers who flocked to Western Australia following the discovery of gold in the 1890s. Life was tough for these early gold diggers, who bravely faced the challenges of the living in the Outback. But while multimilliondollar mining corporations have replaced the smaller gold prospecting operators, and Kalgoorlie-Boulder has been transformed into a modern cosmopolitan town, reminders of the 'wild days' are everywhere you look.

Soak up the rich gold rush history with a road trip along the captivating Golder Quest Discovery Trail. Journey through rich red landscapes, Outback pubs, historic hotels, active gold mines and some of the region's most alluring ghost towns. The Golden Quest Discovery Trail is an iconic road trip itinerary you don't want to miss. Kalgoorlie Visitor Centre, 316 Hannan Street, Kalgoorlie

Phone: (08) 9021 1966 Email: visitors@kalgoorlietourism.com

kalgoorlietourism.com

NORSEMAN

Norseman is a historic gold mining town and Western Australia's gateway to the Nullarbor. Legend has it that a prospector named Laurie Sinclair tethered his horse 'Hardy Norseman' to a tree overnight in the 1890s. By morning, the horse had unearthed a piece of gold-bearing quartz by pawing the ground. Over five million ounces of gold have been taken out of Norseman, making it the second richest goldfield in WA. Norseman is also one end of the Granite and Woodlands Discovery Trail, a 300-kilometre unsealed road from Norseman to Hyden with excellent interpretive signage and some of Australia's most pristine woodlands. Norseman offers a range of services and facilities for travellers. Don't miss: • Beacon Hill Lookout and Walk Trail. A 360° panorama of town and

- surrounding bushlands
- Tin Camels and the statue of Norseman
- Dundas Coach Road Heritage Trail
- Get your Nullarbor crossing certificate from the Tourist Centre
- Gemstone fossicking, ancient Dundas Rocks and Bromus Dam picnic area Traversing through the Great Western Woodlands - the largest unfragmented temperate woodlands left in the world. Twice the size of Tasmania, it holds a staggering 20 per cent of our country's plant species

Norseman Visitor Centre 78 Prinsep Street

Information, accommodation and maps

Phone: (08) 9039 0040 Email: tourism@dundas.wa.gov.au

DETOUR: ESPERANCE

Ensure you make time for a visit to Esperance, home of Lucky Bay, crowned

'World's Best Beach 2023'

Esperance is a picturesque coastal town with Australia's whitest sands, striking turquoise waters and wild landscapes making it one of the most visually captivating places in the country.

The Recherche Archipelago is made up of a necklace of more than 110 islands and islets, adorning the coast of this beautiful region. There are

- many spectacular attractions and tours including: • National Parks. There are six in the area with Australia's whitest beaches, flora and fauna and camping facilities. Drive yourself or take a 4WD tour
- Wildlife cruise of the bay. Observe sea lions, sea eagles, dolphins, whales (June–October) and many species of birds such as the rare Western Cape
- Barren geese
- The Great Ocean Drive. Discover the Wireless Hill Lookout, Twilight Cove,
- historic Observatory Point and wind farms

visitesperance.com

BALLADONIA

Loosely translated, 'Balladonia' comes from the Aboriginal word meaning 'big red rock'. Balladonia made world headlines in 1979 when space debris from Skylab landed 40 kilometres east on Woorlba Sheep Station.

- Cultural Heritage Museum, featuring computer-controlled interactive technology to recreate the area's history (Balladonia Hotel complex) Arid Desert Woodland (counted among the world's oldest and most
- dense landscapes) Newman Rocks is a popular spot for a break from the long black strip (one kilometre off road)

CAIGUNA

The stunning Baxter Cliffs are named after Edward John Eyre's overseer, John Baxter, who lost his life on 29 April 1841. The '90 Mile Straight' from Caiguna to Balladonia is the longest straight stretch of highway in Australia (146.6 kilometres)

 Caiguna Blowhole half a kilometre west of Caiguna (follow the signs) 'Australia's longest straight road' sign (photo opportunity)

COCKLEBIDDY

Originally established as an Aboriginal mission in early pioneer times, it is a nature lover's paradise.

- Chapel Rock formation and picnic area, located four kilometres east of Cocklebiddy. Look for a track on the side of the road
- Twilight Cove is a popular fishing and whale watching spot, 32 kilometres south of Cocklebiddy (4WD track)
- Eyre Bird Observatory (approx. 50 kilometres south of Cocklebiddy) Phone (08) 9039 3450 Spectacular Baxter Cliffs and Nuytsland Nature Reserve are located
- south-west of Cocklebiddy by way of a rough 4WD track. Check road conditions locally

MADURA

Midway between Adelaide and Perth, Madura Station was settled in 1876 and bred horses for the British Army (India).

• Madura Pass has spectacular views of the Roe Plains and views towards the Southern Ocean from the lookout at the top of the pass

MUNDRABILLA

Descending from the Nullarbor Plain, via scenic Eucla Pass, Mundrabilla has regular services for the traveller.

 Australia's biggest meteorite was discovered nearby, weighing over 10 tonnes EUCLA

In the early 1900s, Eucla had a population of over 100 and was the busiest telegraph station in Australia beyond the capital cities.

The Eucla Telegraph Station opened in 1877 and helped link WA with the rest of Australia and the world, sending 11,000 messages annually (just 33 years after Samuel Morse invented the telegraph). The first message sent to Perth on 8 December 1877 stated 'Eucla line opened. Hurrah'.

Old Telegraph Station ruins four kilometres south of highway

• Eucla National Park and Delisser Sandhills (4WD recommended)

Pronounced 'For-rest', this old railway siding and settlement is 121 kilometres north west of Eucla. It was established in 1916 during construction of the Trans-Australian Railway. A true taste of remote living, Forrest is arrived at after four hours driving on an unsealed road.

 Rock-hop in 4WD • Fuel, accommodation and camping. Refer to forrestairport.com.au

s a auarantine checkpoint at WA/SA Border Village for traffic entering Australia and at Ceduna for traffic entering South Australia. Fruit,

Rich in History, pripping with charisma. **EXPLORE THE GOLDEN QUEST DISCOVERY TRAIL**

Set off on an adventure along the Golden Quest Discovery Trail to discover the unique prospecting heritage of the Goldfields. Learn about times gone by and the early pioneers of the gold rush era and their discoveries while meeting local outback characters, discovering ghost towns, visiting charming pubs, exploring wide open spaces, incredible starry night skies, and so much more. Get back to nature and explore the red, rugged earth of the Goldfields region like you've never seen it before along this historic 965km self-drive adventure

Download the Free Golden Quest Discovery Trail app, functional off-line, or purchase the Guidebook to enhance your trail adventure. The guide is available via e-book, audio tracks, and hardcopy











- Woody Island, ultimate overnight and day trip adventures
- Fitzgerald River National Park. Over 1600 species of wildflowers

Esperance Visitor Centre Museum Village, Dempster Street

Phone: (08) 9083 1555

Email: info@visitesperance.com

WESTERN AUSTRALIA



Acclaim Gateway **Tourist Park** Norseman

Fully self-contained cabins and onsite vans Powered, drive through

- and camping sites Two large spotless ablution
- blocks and disabled facilities Laundry, barbecues and camp kitchen

Norseman

P: 08 9039 1500

Mob: 0438 188 118

Pet-friendly (sites only) Ideal base from which to explore

E: gateway@acclaimparks.com.au

- contemporary design and enjoy a range of experiences Less than one-kilometre from the Prinsep Street (Next to Caltex),
 - town centre and a stone's throw from Esperance Bay

and culture

P: 08 9072 0044 or 1800 440 508 E: admin@esperanceapartments.com.au esperanceapartments.com.au

Esperance Island

View Apartments

On a pristine section of coastline

Our apartments exude a sense

of place and space that mirrors

One and two-storey apartments,

appointed with natural timber or

terracotta floors, complemented by

among the best in the country, world-

class. self-contained accommodation

Esperance's unique beauty, contrasts



Experience A range of family friendly 'AGRICULTURE' tours.

Oake Marsh Farm Half Day, 2-5pm Learn the purpose, craft and lifestyle of farming Meet, feed and pet our farm animals See, Touch and Taste Full day, 9am–4:30pm,

- minimum four people Esperance Stonehenge, Oake Marsh Farm, Yirri Grove and Esperance Distillery Morning tea, lunch, glass of wine and gin
- tastings included Son et Lumiere Oake Marsh Farm, 7–9pm, meet on farm
- Guided 3.5 km night walk Stories of Esperance history and folklore
- Mob: 0438 935 996 E: EspFarmExp@gmail.com 💐 esperancefarmexperience.con Bookings Essential



SureStay Collection by Best Western

- Enjoy and experience beautiful, picturesque Esperance and surrounds, whilst our friendly team take superb care of you! Quality assured, great value accommodation and service ensuring an effortless stay and a reliable hotel experience.
- Located opposite the Bay Spacious, air-conditioned motel rooms
- Guest pool and barbecue area Locally renowned 'Seasons Restaurant'
- FREE Wi-Fi and guest laundry Foxtel including movies and sport
- 44-46 The Esplanade, Esperance P: 08 9071 1999

esperance@hospitalityinns.com.au ospitalityinnesperance.com.au



Hospitality Kalgoorlie, **SureStay Collection**

- by Best Western Experience our special brand of Goldfields hospitality and relax in our spacious
- air-conditioned, well-appointed motel and executive rooms and enjoy the personalised and friendly service our team is renowned for. Guest pool and barbecue facilities
- Locally renowned 'Katherine Station Restaurant'
- Free Wi-Fi FREE guest laundry
- Foxtel including movies and sport 560 Hannan Street,

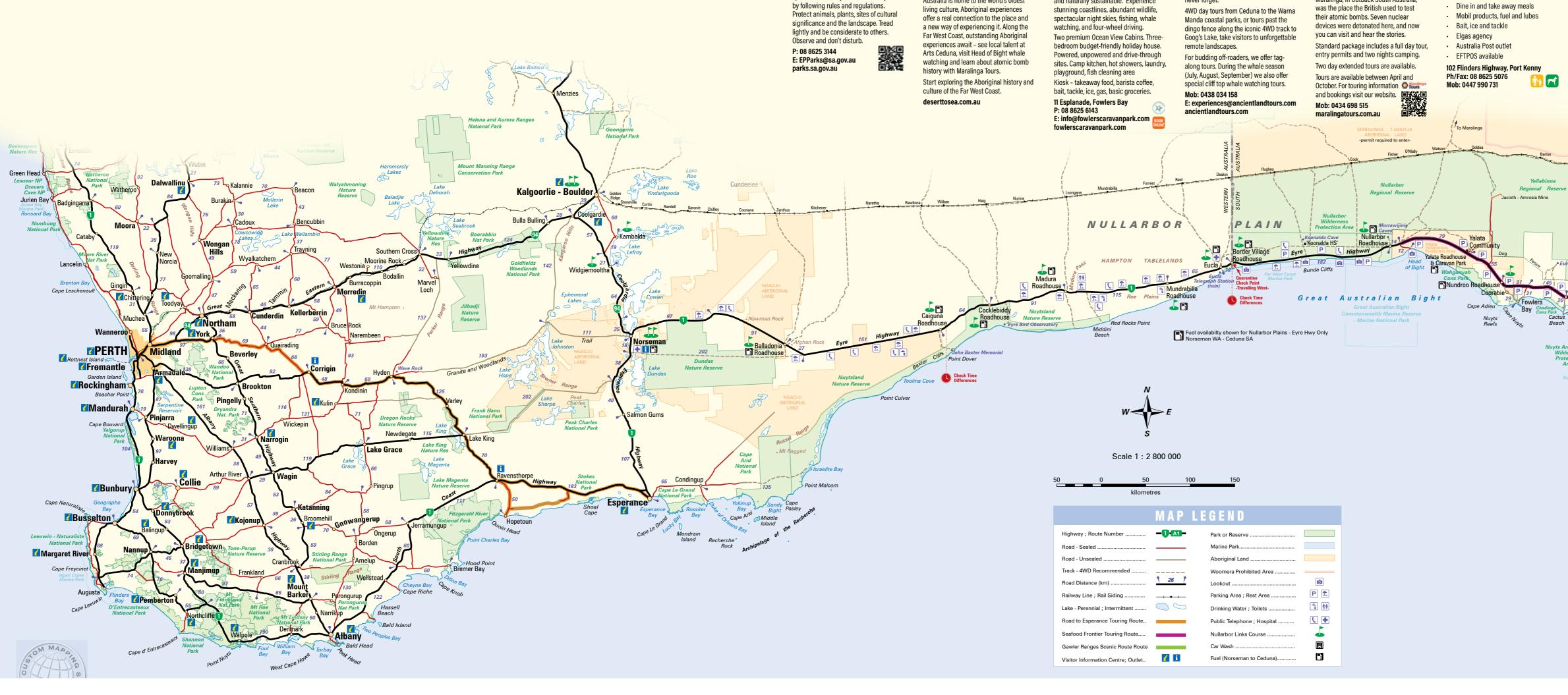
Kalgoorlie P: 08 9021 2888 kalgoorlie@hospitalitvinns.com.au hospitalityinnkalgoorlie.com.au



Norseman Apartments

- Self-contained, two-bedroom apartments Sleeps four to six guests Private, quiet location. Walking distance
- to shopping, hotel and community pool Off street, undercover parking
- Fully equipped kitchens (stove, microwave, fridge,
- Nespresso coffee machine) 50 inch Smart TV with Telstra TV, Free
- NETFLIX and Free NBN Wi-Fi included Own laundry with washer and dryer, iron
- Air-conditioned and heated Quality bedding, doonas, pillows and linen
- Ideal for short-term or longer-term stays 64 Angove Street, Norseman WA

Mob: 0476 644 400 E: admin@norsemanapartments.com.au norsemanapartments.com.au




WWW.FITZGERALDCOAST.COM.AU FITZGERALD BIOSPHERE COAST, WA




MUST BOOK

ONLINE

0.50 itzgerald River National Park. Camp fees apply Starvation Bay & Mason Bay Campgrounds mily and pet friendly. Camp fees apply. Sites are all unpowered. To find out more visit www.fitzgeraldcoast.com.au Ph: (08) 9839 0000







Caravan Park & Villas

- Discounted rates all year round! Beautiful, pristine, quiet beachfront location 6kms from town centre Glorious sunset views across the bay Spacious, immaculate, fully selfcontained one, two, and threebedroom villas (no pets) Modern ensuite park sites
- Huge power/water park sites are pet-friendly Five Star ensuite style ablutions Retransmitted TV 7, 9, 10, SBS and 2

Free Wi-Fi and barbecues Liquor licence beer and wine sales 101 Little Islands Road, Streaky Bay 4kms from Flinders Hwy turnoff.

dscaravanpark.com.ai

E: info@streakvbavisla

P: 08 7600 0020



Care for the **Nullarbor Wilderness**

Protection Area The Nullarbor and Bunda Cliffs are special. Visit safely and sustainably



Nuttbush Retreat **Caravan Park and Function Centre**

- Located 40 kilometres west of Port Augusta on Eyre Highway Powered and unpowered sites
- Air-conditioned family/twin/double/ single and bunk rooms
- Ask about our contractor rates Licensed woolshed dining and
- conference room (bookings essential) Swimming pool • Recreation room
- Equipped camp kitchen Barbecue and laundry
- Pets allowed (conditions apply)

P: 08 8643 8941 E: contact@nuttbush.com.au nuttbush.com.au



Desert To Sea

° SEA Far West Aboriginal Tourism Desert To Sea brings you culturally rich, authentic Aboriginal tourism offerings on South Australia's Far West Coast. Australia is home to the world's oldest



Discover Kimba! Just off the Eyre Highway, Kimba is a perfect haven for travellers.

Stav at our free camp. Not self-contained? There are plenty

- of accommodation options Visit Workshop26 and find a
- treasure to take home
- Marvel at the Big Galah Wander the Roora Nature Trails, watch
- the sunset from Whites Knob Lookout Explore the Eastern Gateway to
- the ancient Gawler Ranges and Lake Gardiner
- Visit the crackling salt flats of Lake Gilles
- Painted silos and street

art isn't to be missed! P: 08 8627 2026

E: council@kimba.sa.gov.au kimba.sa.gov.au



Fowlers Bay

Caravan Park Located on the beautiful Fowlers Bay foreshore, opposite a 300m long solar-lit ietty. Off-grid, environmentally friendly and naturally sustainable. Experience



Streaky Bay Visitor Centre

Souvenirs and local handmade goods Moore's Boat Ramp launch permits

- Public Wi-Fi and public computer Conference facilities/room hire/
- training facilities Administration services – printing
- scanning/emailing Marketing design and printing
- SA National Park pass outlet Services Australia Agency (Centrelink)
- Eyre Plus Office Arts, Cultural and Community
- Development 21 Bay Road, Streaky Bay

P: 08 8626 7033 E: info@streakybay.sa.gov.au

streakybay.com.au Instagram: @streakybay.visitorcenti





Ancient Land Tours Take a Trip on the Wild Side

An iconic destination, the Far West of SA is a little rough, a little rugged – an adventure you must prepare for but will never forget.

Chinta Air - Scenic Flights

From Ceduna, enjoy scenic flights to view the stunning west coast scenery all year round. June to October only, take a scenic flight from Nullarbor Roadhouse over the Head of Bight Marine Park to see the southern right whales and the Bunda Cliffs on the edge of the Nullarbor. Bookings essential.

Ceduna Airport, Ceduna Nullarbor Roadhouse, Nullarbor (June-September)

P: 08 8625 9051 Mob: 0428 244 682 chintaair.com.au



Not Kazakhstan, Not Nevada... It's South Australia's Maralinga Atomic Bomb Test Site Tours Maralinga, in Outback South Australia,



Hotel Motel

SOUTH AUSTRALIA

- 15 executive rooms overlooking the Bay and 42 deluxe rooms Bistro and bar open daily for lunch,
- dinner, snacks and drinks Sports bar open daily, pool table, Pub
- Keno, Lotto and UBET services and large flat screen TVs
- Gaming room with 40 machines
- Cellarbrations bottle shop Conference facilities
- Free Wi-Fi Guest laundry

cedunahotel.com.au

Secure car parking
 Addition

Reservations: 1800 655 300 P: 08 8625 2008 E: frontoffice@cedunahotel.com.au



Port Kenny Caravan Park and Roadhouse

- Ensuite cabins
- Cabin sleeps five Bunkhouse

17



W railwaymotel.com.au



A SMORGASBORD OF

NATURE'S GENEROSITY







Tourist Park Friendly onsite owners/managers

- Easy 400-metre walk
- to town and beach All facilities immaculate
- Ensuite cabins
- Drive-through ensuite sites Powered sites
- Laundry facilities
- Free barbecues
 Free Wi-Fi

 LPG gas bottle refills 29 McKenzie Street, Ceduna

P: 08 8625 2150 P: 1800 252 140 (FREECALL) E: rest@cedunatouristpark.com cedunatouristpark.com



Arts Ceduna

P: 08 8625 2487

Mount

artsceduna.com.au

E: marketing@artsceduna.com.au

E: artsadmin@artsceduna.com.au 👩

Arts Ceduna sells artwork on behalf of at least 136 artists in the Far West region of South Australia. Artists from the Far West Coast of South Australia are strongly influenced by their environment. Artists have strong connections to Country. This diverse cultural environment of land, sea and desert is reflected strongly in the work of the artists. Authentic Aboriginal made artworks ranging from lino-prints, paintings, ceramics, artefact and merchandise.



Penong Caravan Park Adjacent to Penong Windmill Museum Close to Cactus Beach and Lake

- Macdonnell Five ensuite fully self-contained
- one or two-bedroom cabins Large drive through powered sites
- Big rigs welcome
- Last point for drinking water
- before Nullarbor Immaculate amenities
- Barbecue and cooking facilities
- Pets welcome Ample off-street parking
- Friendly onsite owners

4 Stiggants Road, Penong P: 08 8625 1111 E: info@penongcaravanpark.com.au penongcaravanpark.com.au



Tumby Bay... it's worth it! Tumby Bay is a beautiful coastal township of 1200 residents. Where the ocean meets our shoreline, you will find a relaxed yet well-appointed town and district with all the amenities and access to adventures that form pleasurable living, together with the openness to accommodate visitors and wanderers. This is a community where peace and potential abound, and which those who value family, friendship, fun and future are happy and proud to call their home.

- Home away from home Studio and Family Apartments Special offer - stay three
- nights for the price of two Silo art by Argentinian Martin Ron Street art by world-renowned artists modrasapartments.com.au



Ceduna Foreshore Caravan Park

- Ocean view two-bedroom villas Two-bedroom self-contained
- ensuite executive cabins New Five Star amenities/disabled facilities
- Linen hire available
- Ocean view double slab powered sites Big rigs welcome/drive through sites Dump point, camp kitchen, laundry, fish and crab cleaning, LPG gas, ice, barbecues and free Wi-Fi
- Pets welcome (conditions apply) Close to boat ramp and CBD

Pool P: 08 8625 2290

P: 1300 666 290 (FREE CALL) E: cedunatoptourist@bigpond.com cedunaforeshorecaravanpark.com.au



Mikkira Station Koala Sanctuary

"The only place in the world that you can see so many wild koalas so close up" Only open to self-drive visitors in winter

- \$30 per day/night
- Visit website for key, permit and map collection
- Unsealed road, so condition varies Bush camp, no power available - water, hot shower (gas), flushing
- toilets and a shelter shed 'Glampers' for hire \$70 Strictly no dogs allowed

Bring own firewood, campfires must be

in a container Shop 1 "Jobomi House"

1/50 Liverpool Street, Port Lincoln Mob: 0419 302 300 visitportlincolnaccommodation.net.ar



Head of Bight **Visitor Centre**

A popular Aboriginal tourist destination, the interpretive centre offers travellers an unparalleled chance to view large numbers of southern right whales from viewing platforms, with the spectacula backdrop of the Bunda Cliffs and superb pristine beaches.

- Car, coach and caravan parking disabled access
- Light food, beverages and
- merchandise Opening times:

headofbight.com.au

whale season 1 June-30 October off season 1 November-31 May

(fees apply) P: 08 8625 6201

Augusta Caravan

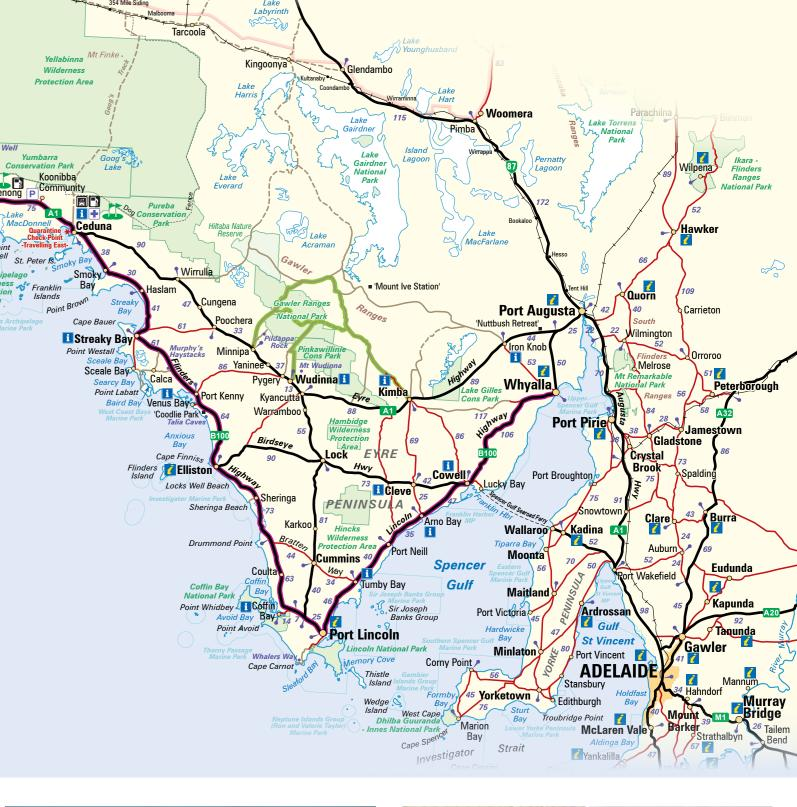
and Campers Augusta Highway, Port Augusta P: 08 8641 0366

E: info@augustacampers.com.au

Elliston Community & Visitor Information Centre Tourist information • Local art and crafts P: 08 8687 9200 E: info@elliston.com.au elliston.com.au

Mt Ive Station

Visit us in the heart of the Gawler Ranges and experience the true Outback. Kiosk, liquor store, fuel, accommodation and camping. Sight-seeing, 4X4, bird watching, Organ Pipes and Lake Gairdne P: 08 8648 1817 mtive.com.au





Are you booked in for a shark dive experience? The Shark Apartments overlook the marina at Port Lincoln and are walking distance for all your shark diving and chartered water tours. These new luxury, studio apartments are spacious and stylishly appointed with: Queen or King-sized bed • Ensuite Air-conditioning • Self-contained kitchens • Flat screen televisions • Quality linen and

towels • Tea, coffee and water • Guest body wash, shampoo/conditioner, body lotion Close to shark cage diving. Head out the door, turn right and Calypso Star Charters is a two-minute walk.

APARTMENTS 4 South Quay Boulevard, Port Lincoln MOB: 0402 252 120 TO BOOK FIND US ON: AirBnB and booking.com



sea waler and sea air... good for

Guests will benefit from beachfront access and inside-outside living. The view never gets old. With nothing between your apartment and the sparkling ocean, the panoramas are impressive. Wake up every morning to the warm golden sun, the sound of waves on the shore and the sea breeze Enjoy a morning run, an evening stroll, local entertainment and enjoy local seafood at one of the many eateries nearby.

These deluxe beachfront apartments offer: King-sized bed / Free Wi-Fi Kitchen with dishwasher, cooktop and oven SMART TV in living room and bedroom / Covered front deck.

15 King Street, Port Lincoln Book on AirBnB and Booking.com **m** 0402 252 120

